

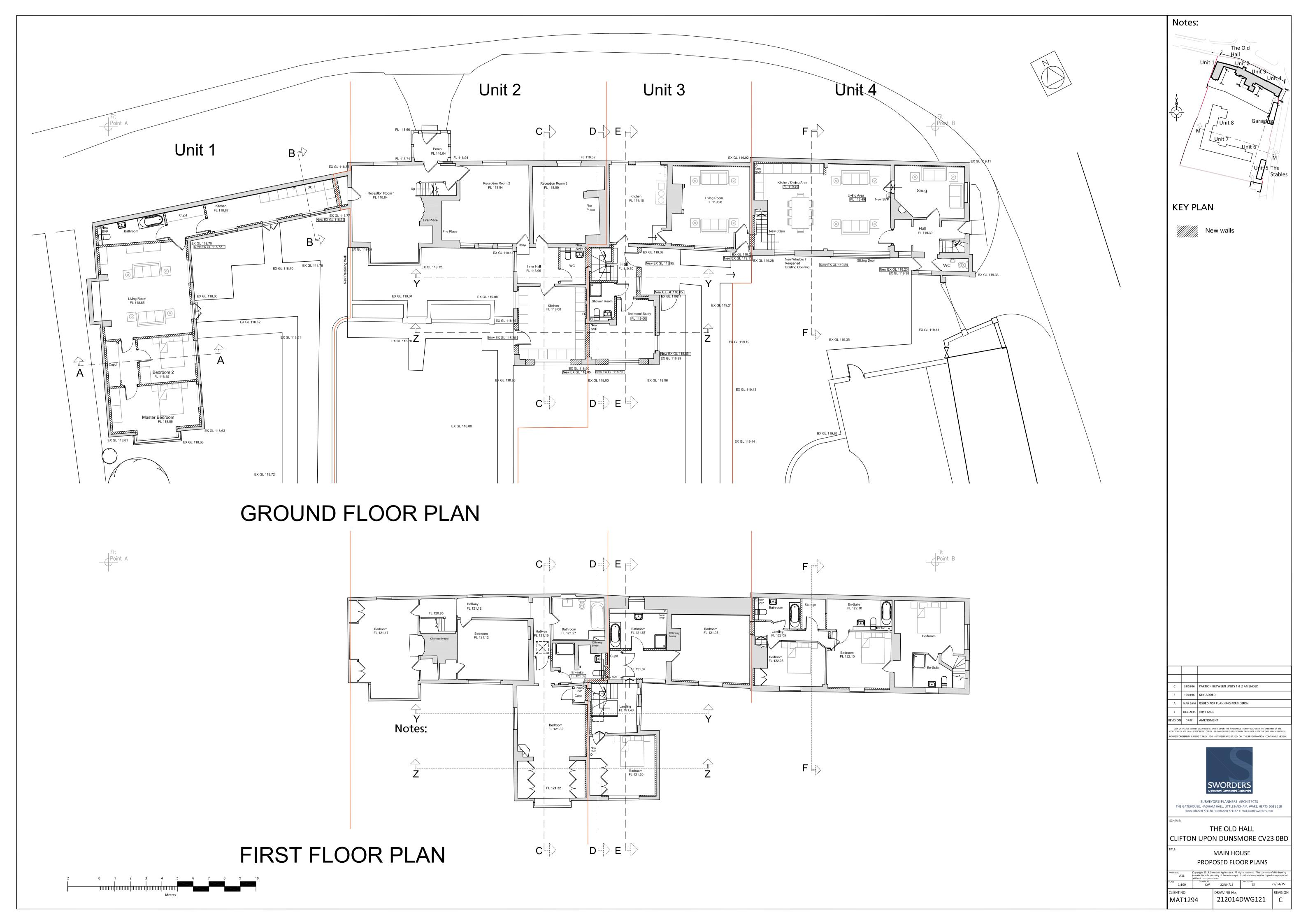
**CLIFTON UPON DUNSMORE - INSET MAP 12** 

Scale 1:4000 (when purched (QAA)

©Crown copyright & database rights 2016 Ordnance Survey 10001941

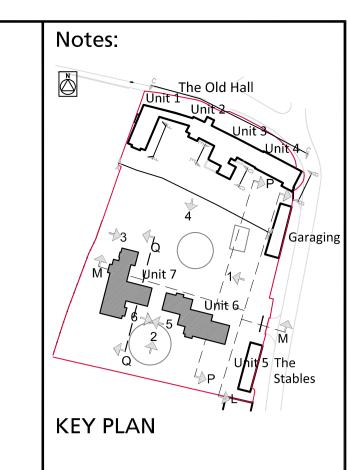






120.11

120.67





Е	5/9/16	UNIT 7 RELOCATED
D	19/07/16	SITE PLAN AMENDED
С	21 JUNE 16	UNIT 8 REMOVED UNTS 6 & 7 REDESIGNED. ELEVATION 5 ADI
В	MAR 2016	ISSUED FOR PLANNING PERMISSION
А	DEC 2015	DORMERS SIZE REDUCED

A DEC 2015 DORMERS SIZE REDUCED

/ 01/10/15 FIRST ISSUE

ANY ORDNANCE SURVEY DATA USED IS BASED UPON THE ORDNANCE SURVEY MAP WITH THE SANCTION OF THE CONTROLLER OF HIM STATIONERY OFFICE. CROWN COPYRIGHT RESERVED. ORDNANCE SURVEY LICENCE MUMBER LIGIDS NO RESPONSIBILITY CAN BE TAKEN FOR ANY RELIANCE BASED ON THE INFORMATION CONTAINED HERE



SURVEYORS | PLANNERS ARCHITECTS
THE GATEHOUSE, HADHAM HALL, LITTLE HADHAM, WARE, HERTS SG1

THE OLD HALL
CLIFTON UPON DUNSMORE CV23 0BD

UNITS 6 & 7

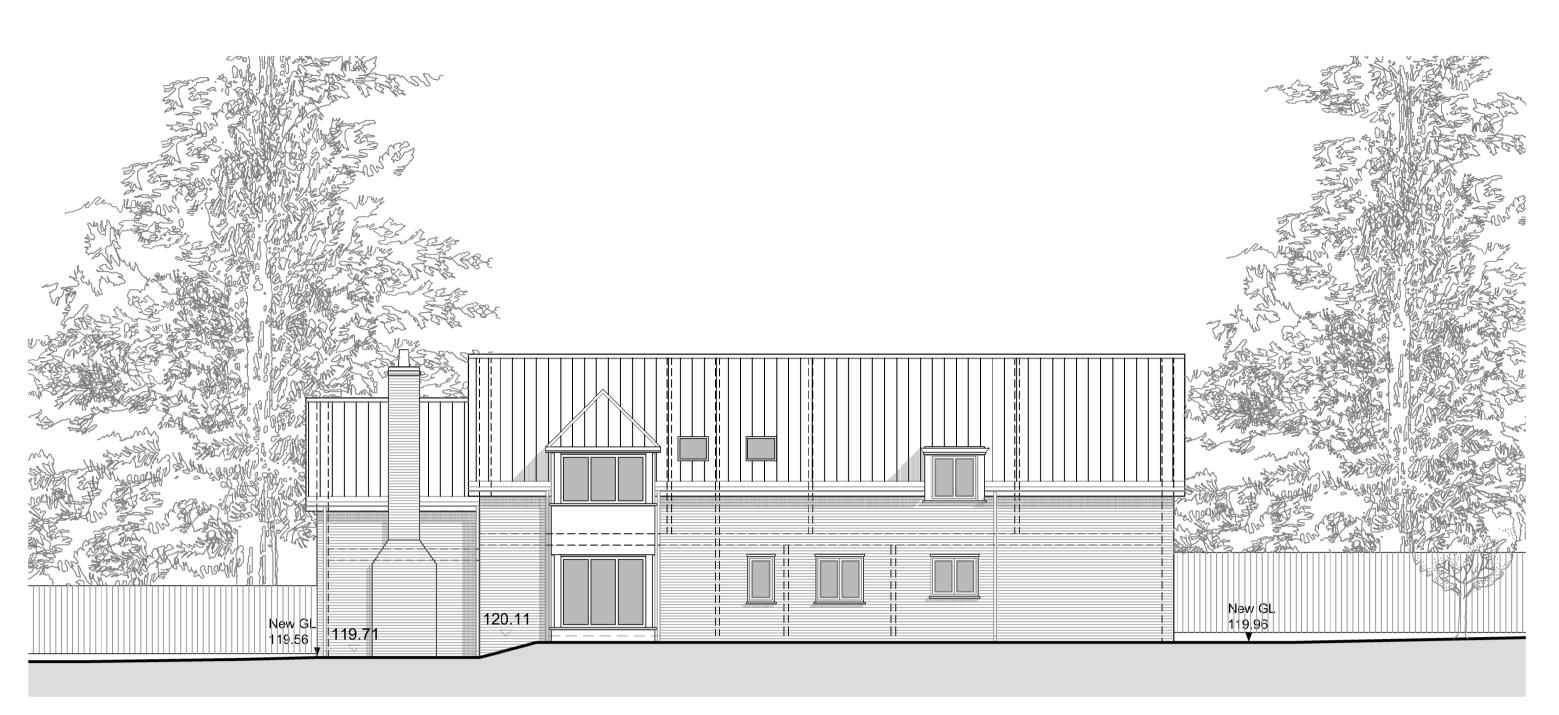
PAPER SIZE:
AlL
Copyright 2015, Sworders Agricultural. All rights reserved. The contents of this drawing remain the sole property of Sworders Agricultural and must not be copied or reproduced without prior permission.

SCALE
1:100
DRAWN BY
MSM
OCT 2015

CHECKED BY
JS
OCT 2015

CLIENT NO. DRAWING No. DWG212014-215 E

PROPOSED ELEVATION 2-2



## PROPOSED ELEVATION 3-3

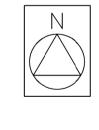


## PROPOSED ELEVATION 6-6



PROPOSED ELEVATION 4-4

Notes:
The Old Hall Unit 1 Unit 2 Unit 3 Unit 4  4 Garaging  M Unit 6  6 5 M
REY PLAN



E	5/9/16	UNIT 7 RELOCATED	
D	19/07/16	SITE PLAN AMENDED	
С	21 JUNE 16	UNIT 8 REMOVED UNTS 6 & 7 REDESIGNED. ELEVATION 6 ADDED	
В	MAR 2016	ISSUED FOR PLANNING PERMISION	
Α	DEC 2015	DORMERS SIZE REDUCED	
/	01/10/15	FIRST ISSUE	
REVISION	DATE	AMENDMENT	
ANY ORDNANCE SURVEY DATA USED IS BASED UPON THE ORDNANCE SURVEY MAP WITH THE SANCTION OF THE CONTROLLER OF 18 M STATIONERY OFFICE. CROWN COPPRIGHT RESERVED, ORDNA NCE SURVEY LICENCE NUM BER 11GO. NO RESPONSIBILITY CAN BE TAKEN FOR ANY RELIANCE BASED ON THE INFORMATION CONTAINED HERE			



SURVEYORS | PLANNERS ARCHITECTS
THE GATEHOUSE, HADHAM HALL, LITTLE HADHAM, WARE, HERTS SG11 2EI
Phone (01279) 771188 Fax (01279) 771187 E-mail post@sworders.com

CLIFTON UPON DUNSMORE CV23 OBD


UNITS 6 & 7

Elevations 3 - 4 & 6

THE OLD HALL

MAT1	294	DWG212	2014-216	ŝ	E
CLIENT NO.		DRAWING No.			REVISION
1:100	DRAWN BY MSM	OCT 2015	JS	(	OCT 2015
PAPER SIZE: A1L	Copyright 2015, Sworders Agricultural. All rights reserved. The contents of this dra remain the sole property of Sworders Agricultural and must not be copied or repro without prior permission.				





th prior permission.

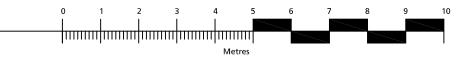
PRAWN BY

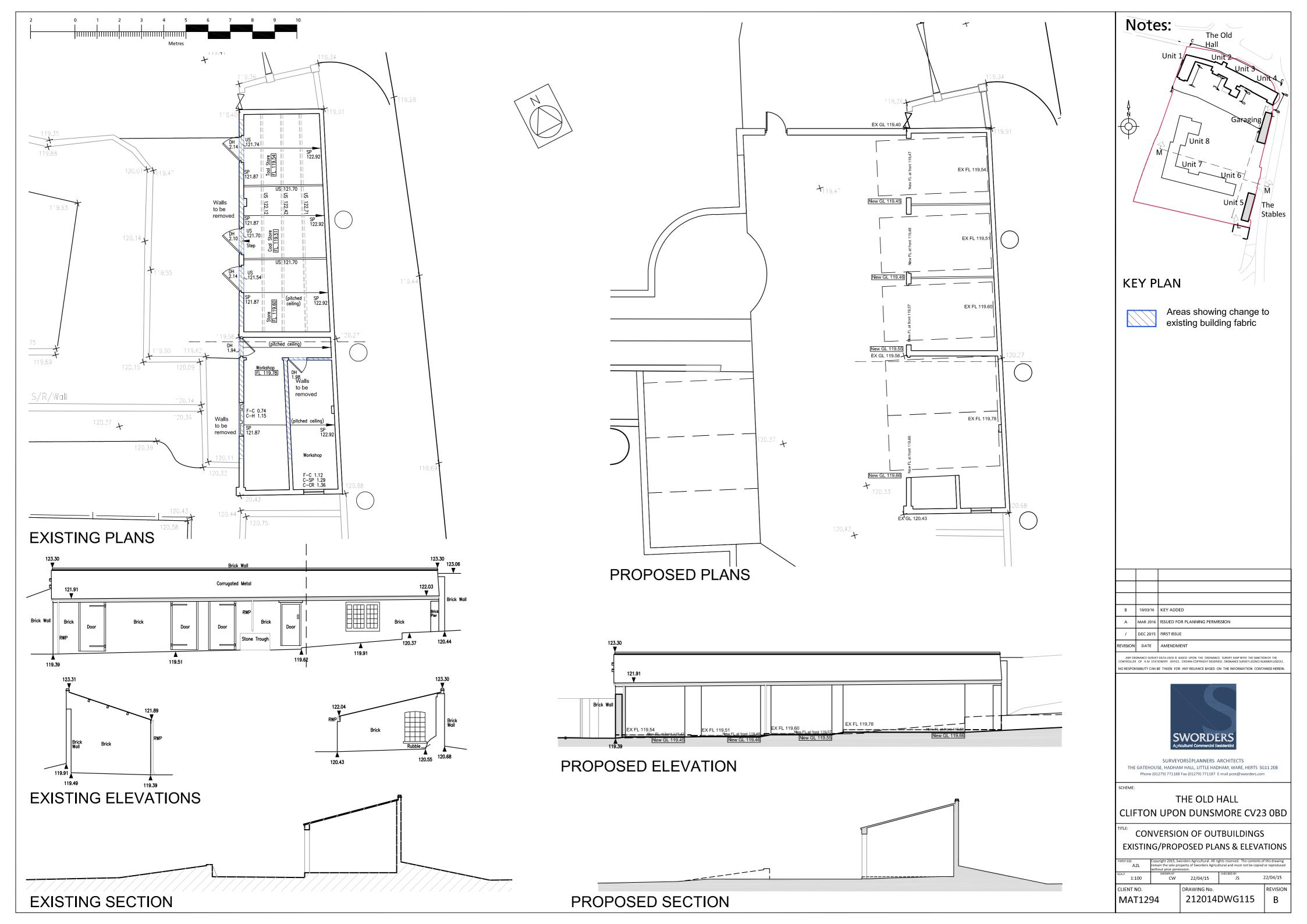
CW 22/04/15 CHECKED BY

JS 22/04/15

MAT1294

212014DWG124 B











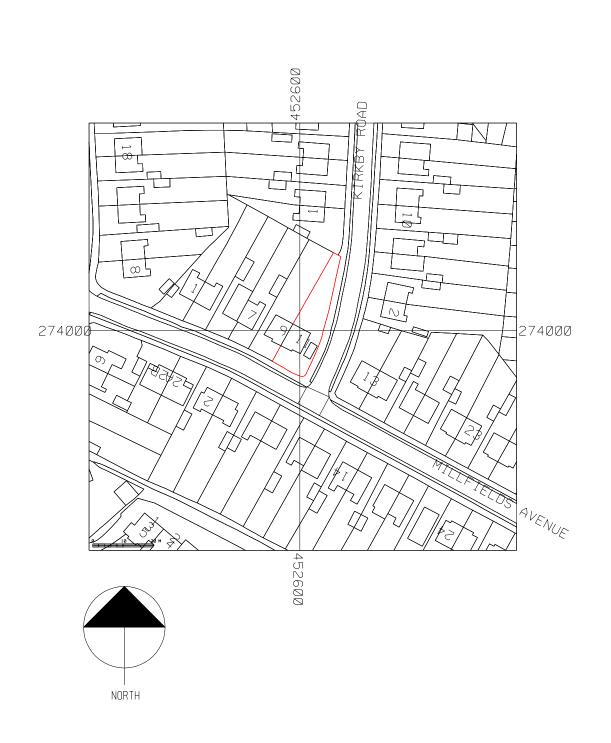












## CHAPMAN DESIGN

REBECCA WALKER RIBA

LELLEFORD HOUSE COVENTRY ROAD RUGBY.CV23 9DT Telephone-07859049197

Client MR AND MRS KOTNANI

Job 11 MILLFIELDS AVENUE, RUGBY

Drawing SITE LOCATION PLAN

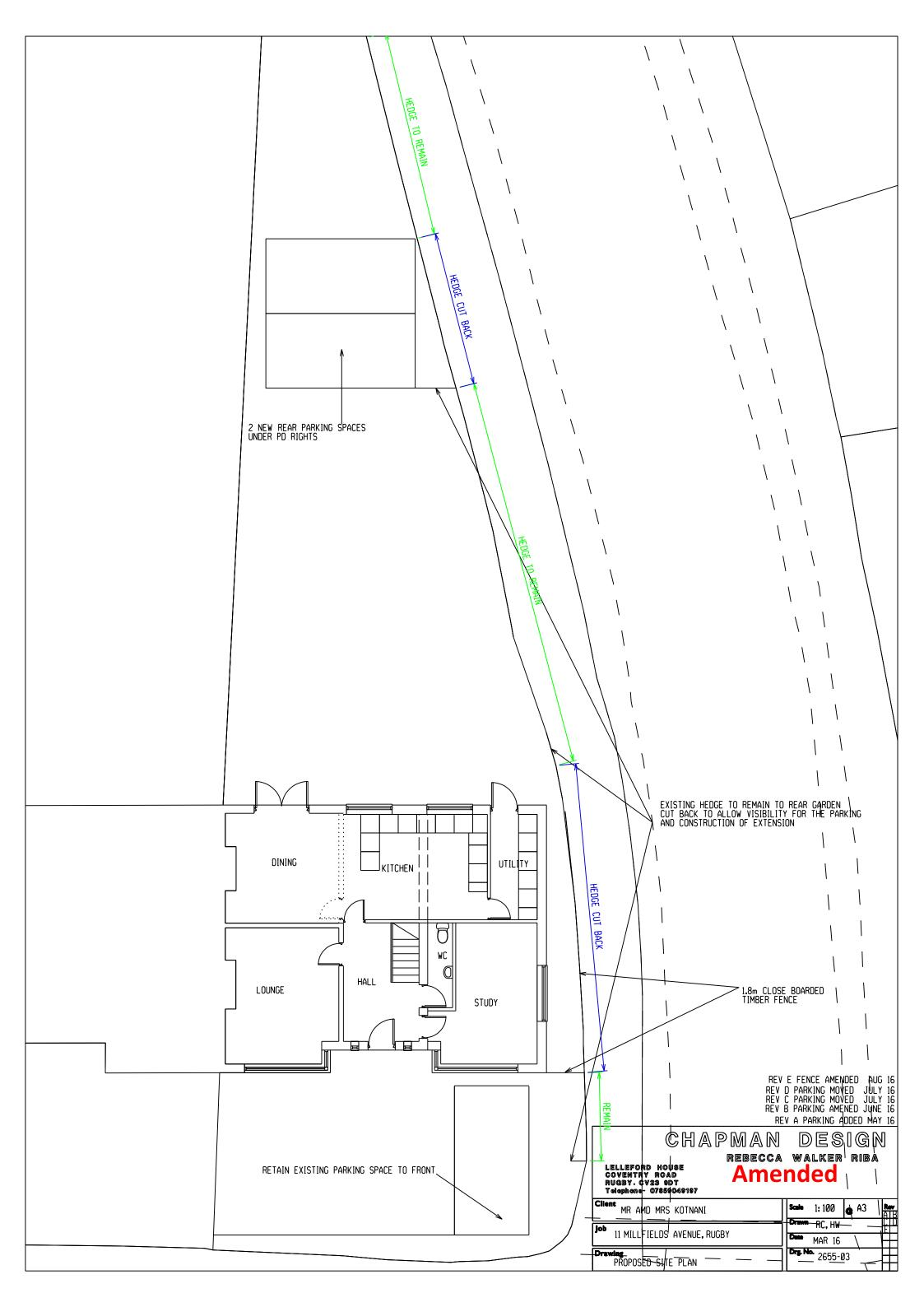
Scale	1: 1000	<b>œ</b> A3	R	~
Drawn	RC, HW			
Date	MAR 16			
Drg. No	2655-L	_P		

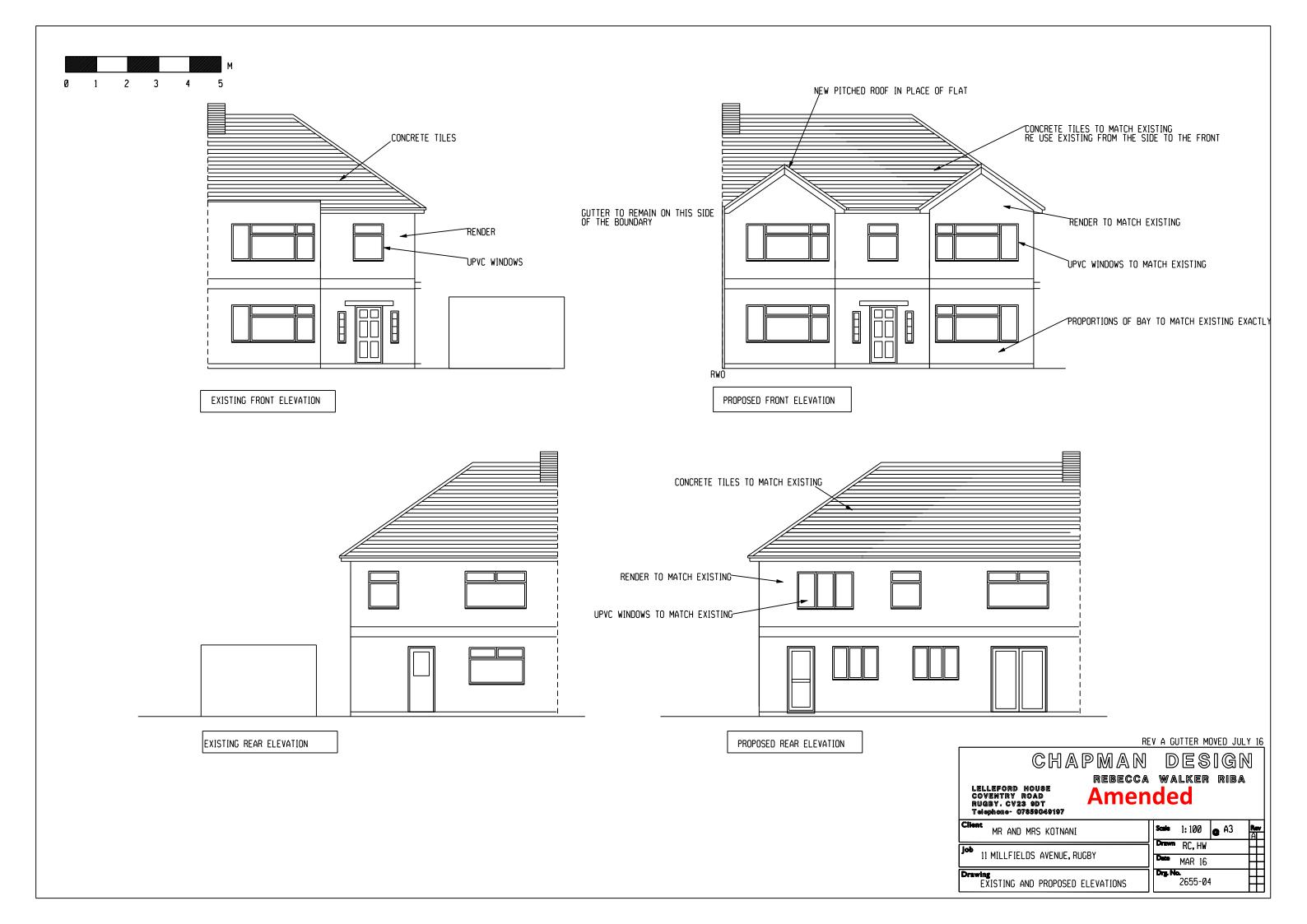




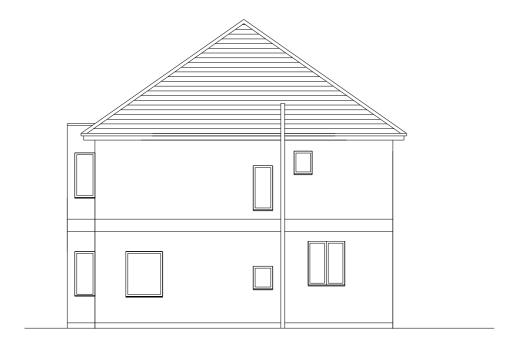






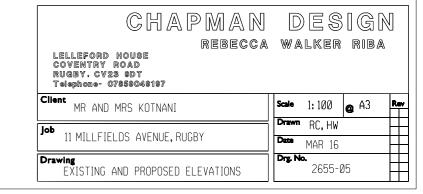




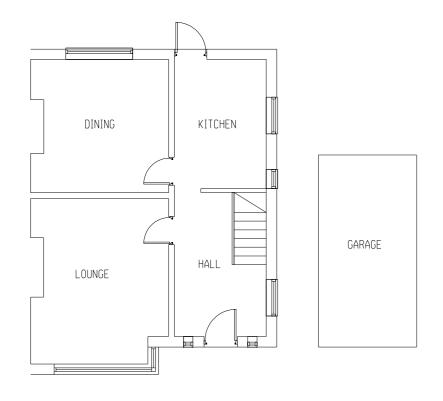


EXISTING SIDE ELEVATION

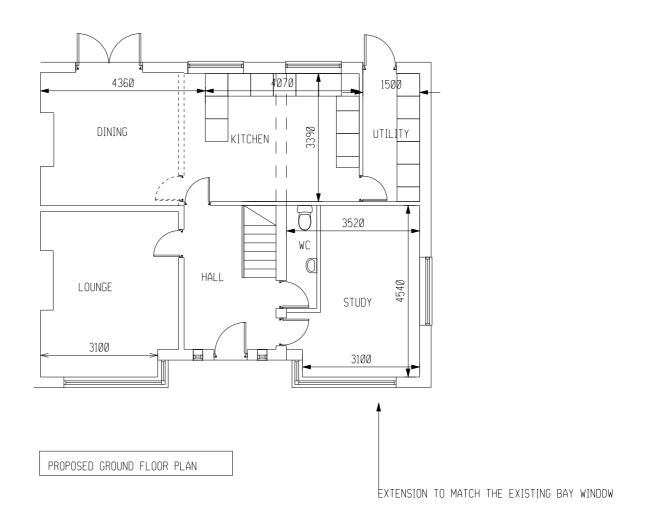
PROPOSED SIDE ELEVATION

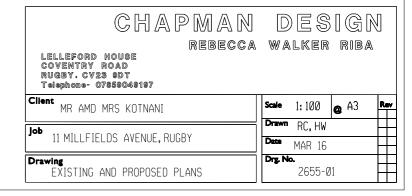


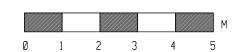


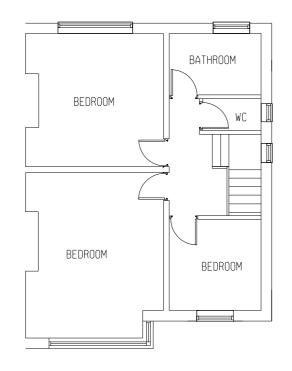


EXISTING GROUND FLOOR PLAN

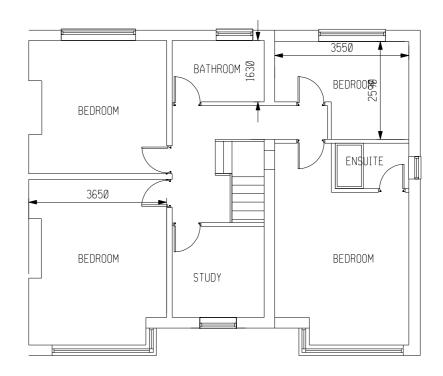




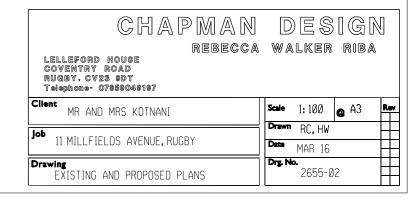




EXISTING FIRST FLOOR PLAN

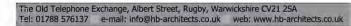


PROPOSED FIRST FLOOR PLAN



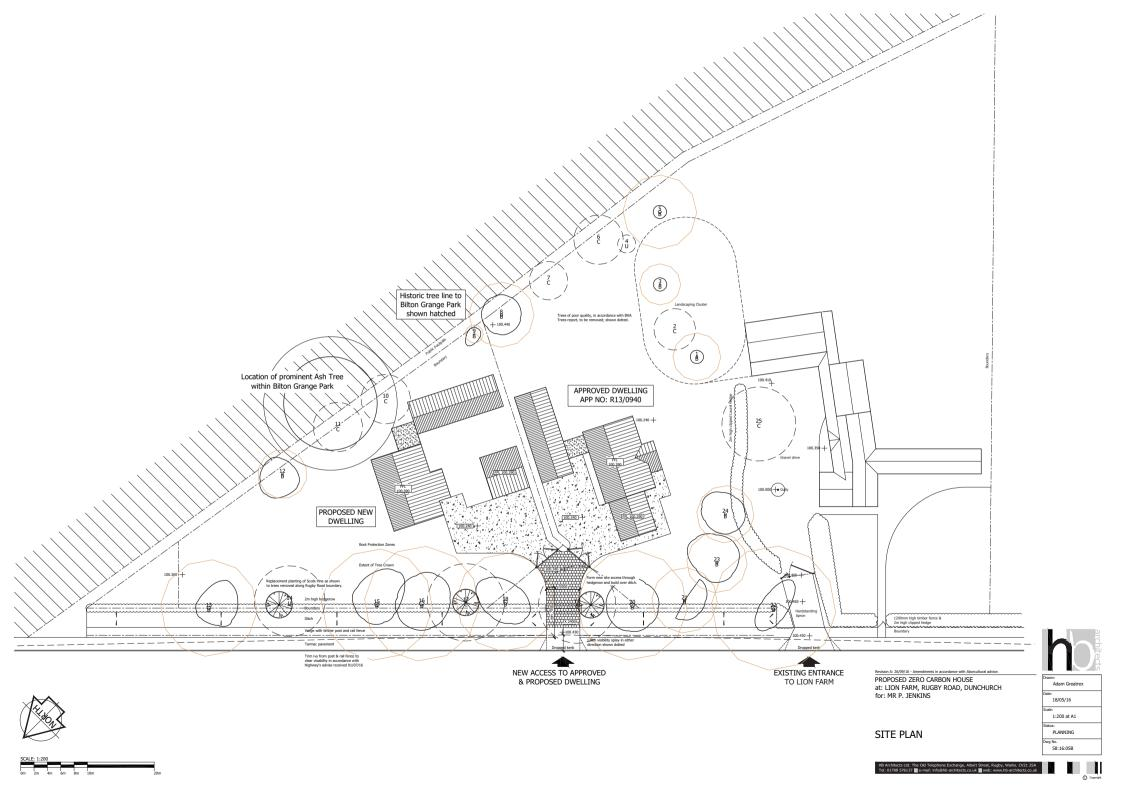


















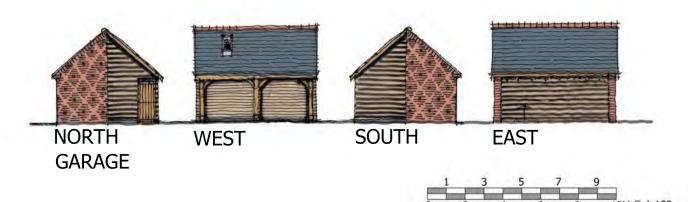
**WEST ELEVATION** 



SOUTH ELEVATION



**EAST ELEVATION** 



Revision A: 06/10/16 - Garage re-orientated.

PROPOSED NEW DWELLING at: LION FARM HOUSE, RUGBY ROAD, DUNCHURCH for: MR P. JENKINS

## SCHEME DESIGN **ELEVATIONS**





13/07/2016

1:100 at A2

Dwg No. 58:16:08A







PROPOSED NEW DWELLING at: LION FARM HOUSE, RUGBY ROAD, DUNCHURCH for: MR P. JENKINS

Richard Palmer 13.10.2016

N.T.S. at A2

Dwg No. 58:16:09

SCHEME DESIGN 3D SKETCH













