

Schedule of Accommodation

All areas are gross external

Building 1	971 sq.m.
Building 1A - New	661 sq.m.
Building 2	450 sq.m.
Building 3	978 sq.m.
Building 4	113 sq.m.
Building 5	96 sq.m.
Building 6	550 sq.m.
Building 7	210 sq.m.
Building 8	1,416 sq.m.
Building 11 - New	2,551 sq.m.
Building 12A - New	506 sq.m.
Building 12B - New	506 sq.m.
Building 12C - New	662 sq.m.
Building 12D - New	662 sq.m.
Building 13	113 sq.m.
Building 15	571 sq.m.
Building 16	831 sq.m.
Total	12,353 sq.m.



aja architects Ilp T: 024 7625 3200
1170 Elliott Court F: 024 7625 3210
Herald Avenue
Coventry Business Park
COVENTRY CV5 6UB

T: 024 7625 3200
F: 024 7625 3210
F: 024 7625 3210
F: 024 7625 3200
F: 024 7625 3210
F: 024 7625 321 T: 024 7625 3200 F: 024 7625 3210

aja architects IIp is a limited liability partnership registered in England No. OC326721

Mitchell Potatoes Ltd

Boots Farm Business Park Straight Mile Rugby

drawing

Proposed Site Context Plan Option 3

scale	1:1250@A1	drawn	mjl
checked	mjl	date	24/2/16





this drawing and design is the copyright of aja architects lip and must not be reproduced in part or in whole without prior written consent. contractors must verify all dimensions on site before commencing work or preparing shop drawings If in doubt ASK. Where this drawing contains any Ordnance Survey mapping material, it has been reproduced under license number 100052278.
Ordnance Survey © Crown copyright

Schedule of Accommodation

All areas are gross external

Building 1	971 sq.m.
Building 1A - New	661 sq.m.
Building 2	450 sq.m.
Building 3	978 sq.m.
Building 4	113 sq.m.
Building 5	96 sq.m.
Building 6	550 sq.m.
Building 7	210 sq.m.
Building 8	1,416 sq.m.
Building 11 - New	2,551 sq.m.
Building 12A - New	506 sq.m.
Building 12B - New	506 sq.m.
Building 12C - New	662 sq.m.
Building 12D - New	662 sq.m.
Building 13	113 sq.m.
Building 15	571 sq.m.
Building 16	831 sq.m.
Total	12,353 sq.m.



aja architects Ilp T: 024 7625 3200
1170 Elliott Court F: 024 7625 3210
Herald Avenue
Coventry Business Park
COVENTRY CV5 6UB

T: 024 7625 3200
F: 024 7625 3210
F: 024 7625 3210
F: 024 7625 3200
F: 024 7625 3210
F: 025 7625 7625 7620
F: 025 762

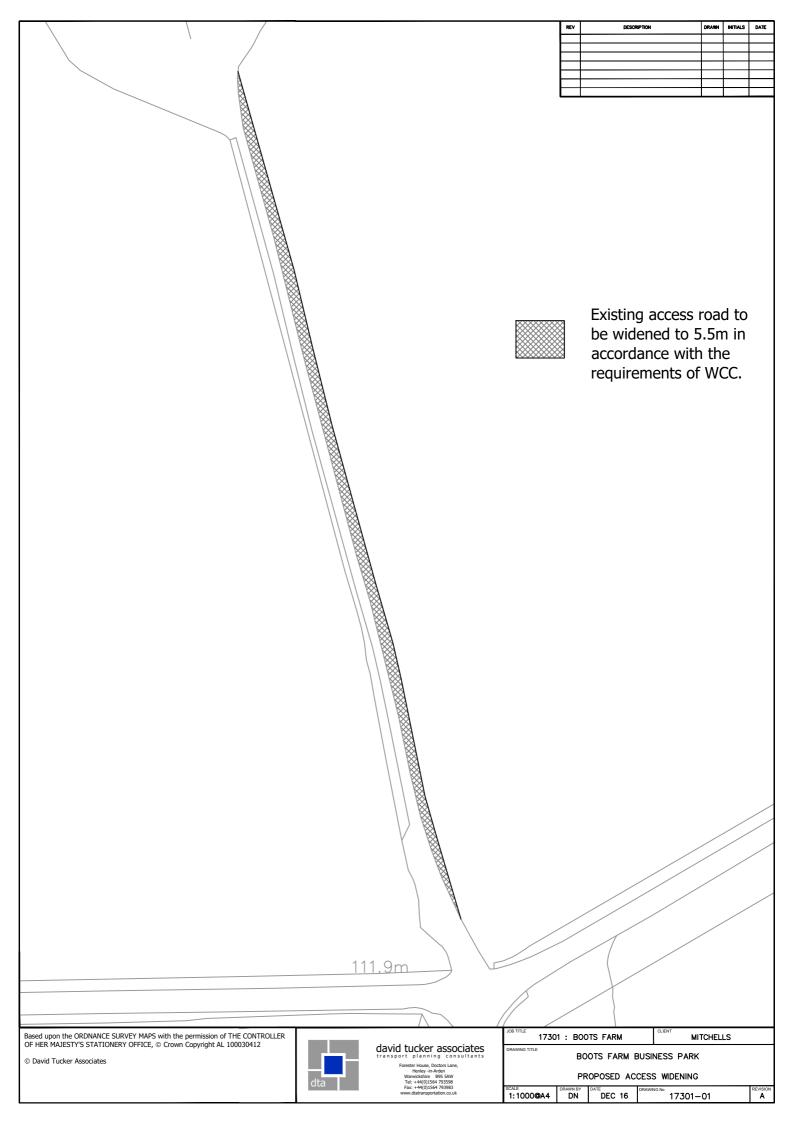
aja architects Ilp is a limited liability partnership registered in England No. OC326721

Mitchell Potatoes Ltd


Boots Farm Business Park Straight Mile Rugby

Proposed Site Layout Plan Option 3

scale	1:750@A1	drawn	mjl
checked	mjl	date	24/2/16









this drawing and design is the copyright of aja architects IIp and must not be reproduced in part or in whole without prior written consent. contractors must verify all dimensions on site before commencing work or preparing shop drawings If in doubt ASK.

Where this drawing contains any Ordnance Survey mapping material, it has been reproduced under license number 100052278.
Ordnance Survey © Crown copyright



aja architects Ilp 1170 Elliott Court

T: 024 7625 3200 F: 024 7625 3210 Coventry Business Park
COVENTRY CV5 6UB

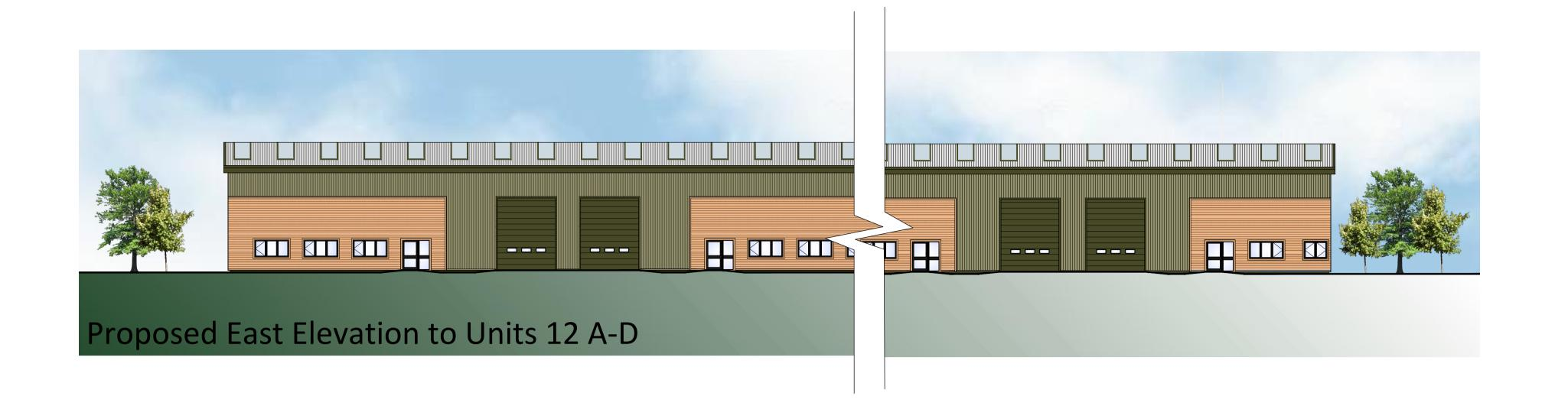
E: aja@aja-architects.com
W: www.aja-architects.com

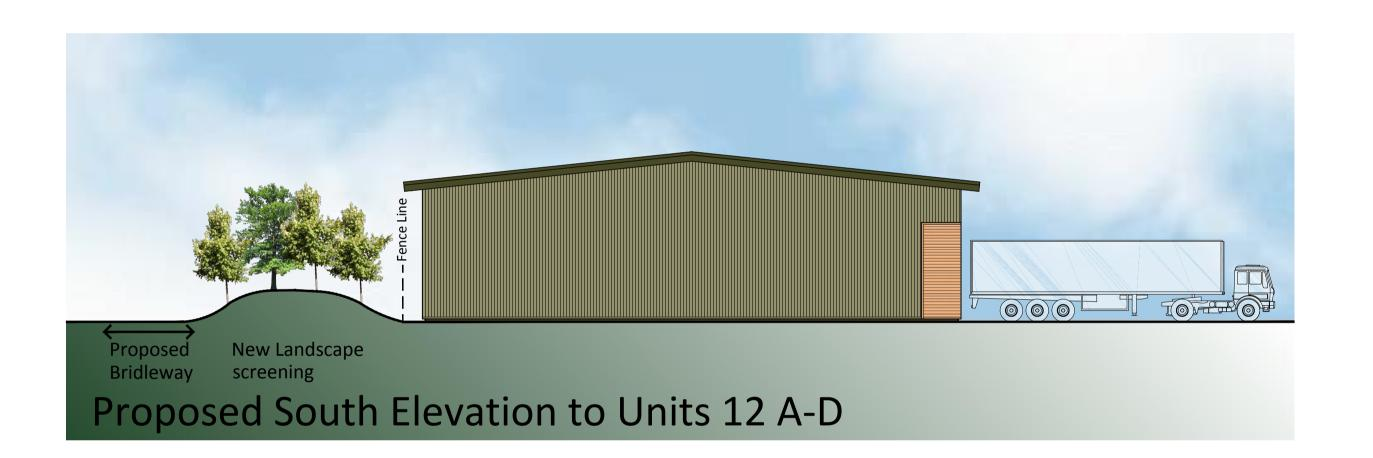
Mitchell Potatoes Ltd


Boots Farm Business Park Straight Mile Rugby

Propsoed Elevations Unit 11

scale	1:200@A1	drawn	up
checked	mjl	date	29/1/16







this drawing and design is the copyright of aja architects Ilp and must not be reproduced in part or in whole without prior written consent. contractors must verify all dimensions on site before commencing work or preparing shop drawings If in doubt ASK.

Where this drawing contains any Ordnance Survey mapping material, it has been reproduced under license number 100052278.
Ordnance Survey © Crown copyright



aja architects Ilp 1170 Elliott Court

T: 024 7625 3200 F: 024 7625 3210 Coventry Business Park
COVENTRY CV5 6UB

E: aja@aja-architects.com
W: www.aja-architects.com

Mitchell Potatoes Ltd

Boots Farm Business Park Straight Mile Rugby

Propsoed Elevations Units 12 A - D

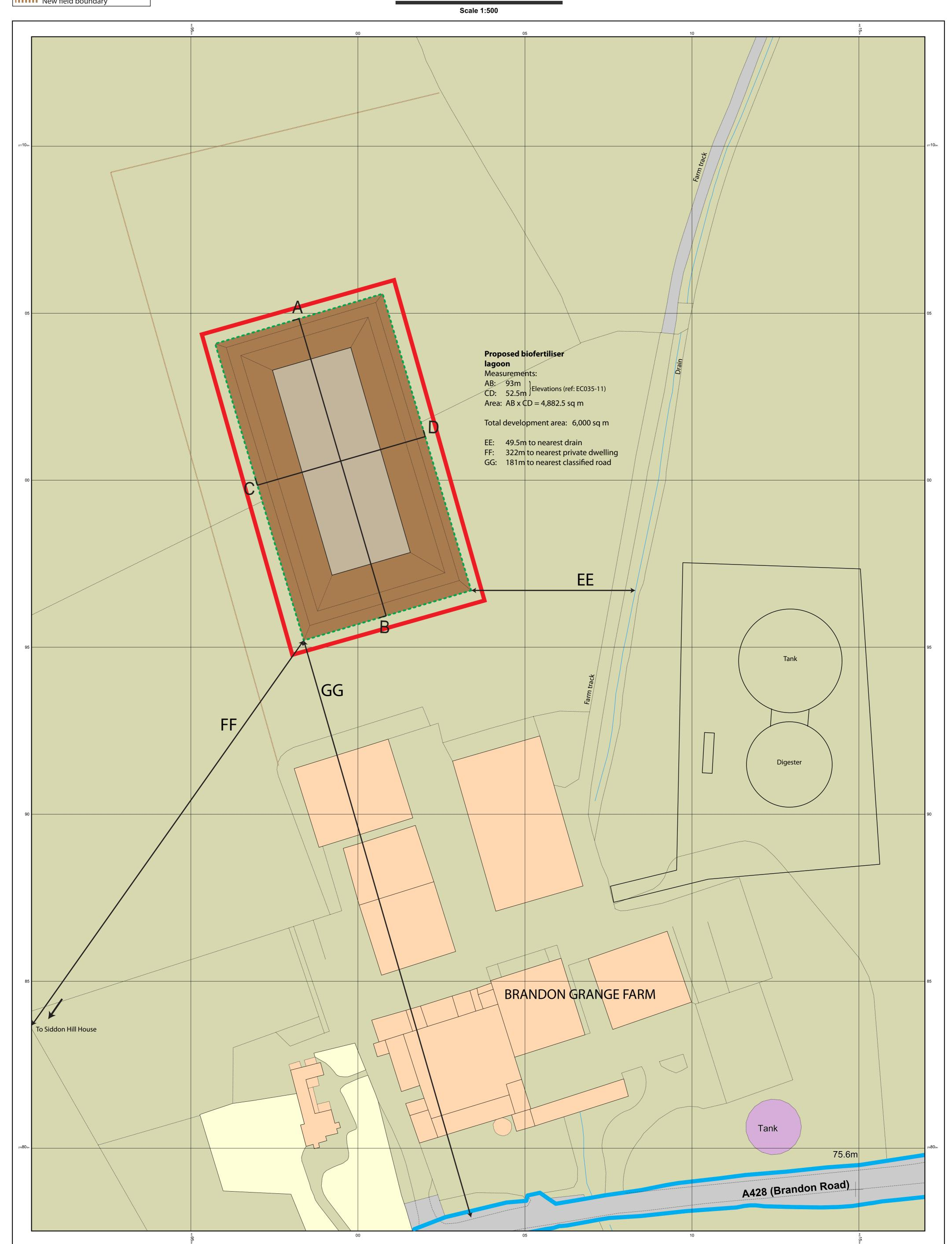
scale	1:200@A1	drawn	up
checked	mjl	date	29/1/16



LOCATION PLAN

Site development (6,000 sq m)
Applicant's land boundary
Stock proof safety fence
New field boundary Scale 1:1250 Proposed biofertiliser lagoon Measurements: AB: 93m CD: 52.5m Elevations (ref: EC035-11) Area: AB x CD = 4,882.5 sq mTotal development area: 6,000 sq m EE: 49.5m to nearest drain FF: 322m to nearest private dwelling
GG: 181m to nearest classified road —Digester BRANDON GRANGE FARM Tank Sidon Hill House





© Crown copyright and database rights 2017 Ordnance Survey 100048957. The representation of road, track or path is no evidence of a boundary or right of way. The representation of features as lines is no evidence of a property boundary.

Supplied by: www.ukmapcentre.com
Serial No:111335
Centre Coordinates:442036,276954
Production Date: 15/03/2017 10:29:32
Lagoon design supplied by: Land & Waterscapes
Drg No: ChanningLG01
Production Date: 18/01/2017

GreenVane
Services
Tel: 01845 595017
Email: info@greenvane.co.uk
© GreenVane Services: 2010 - 2017

GS Ref:
Scale:
Title:
Date:
Drawn by:
Version:

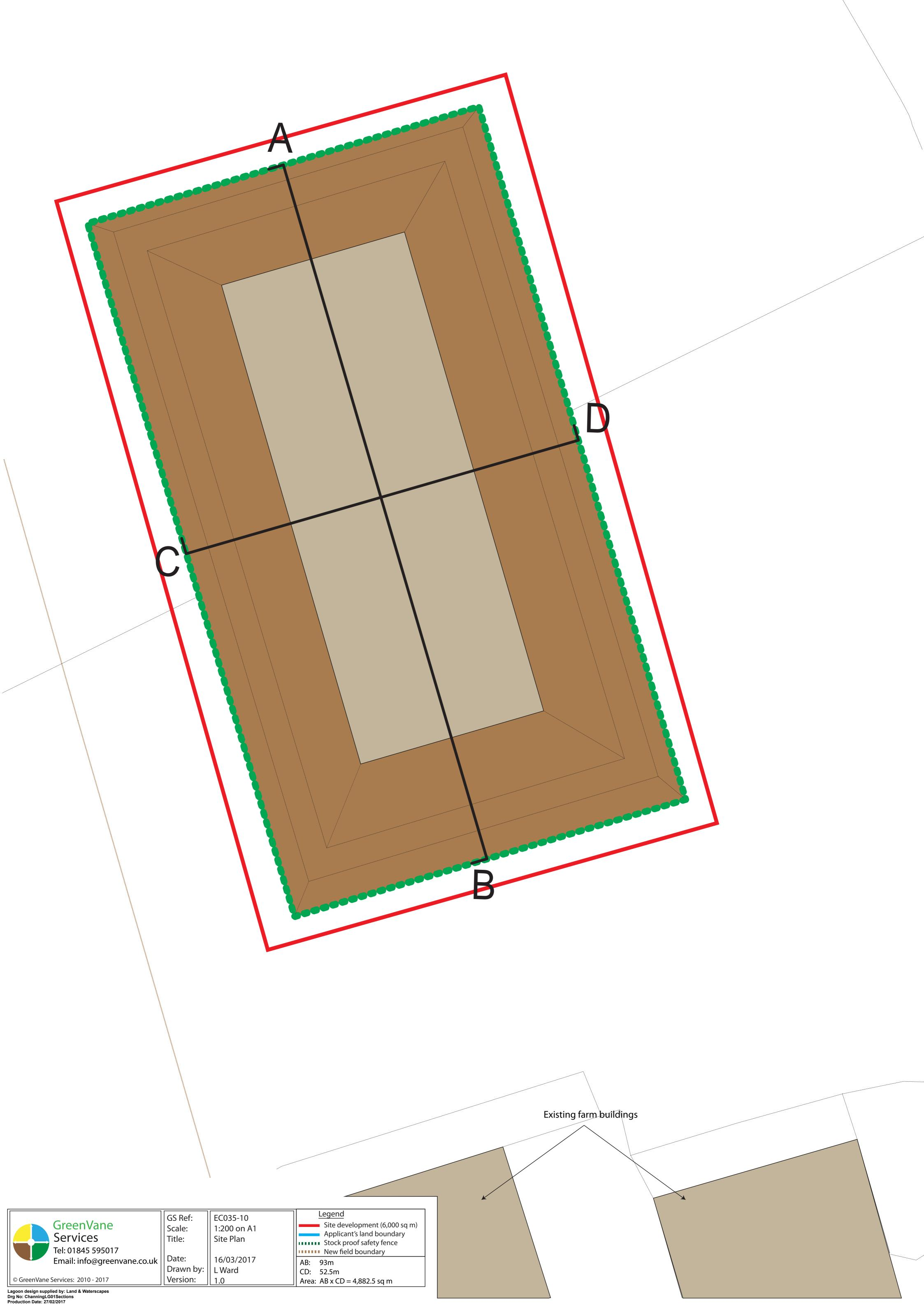
EC035-09


Block Plan

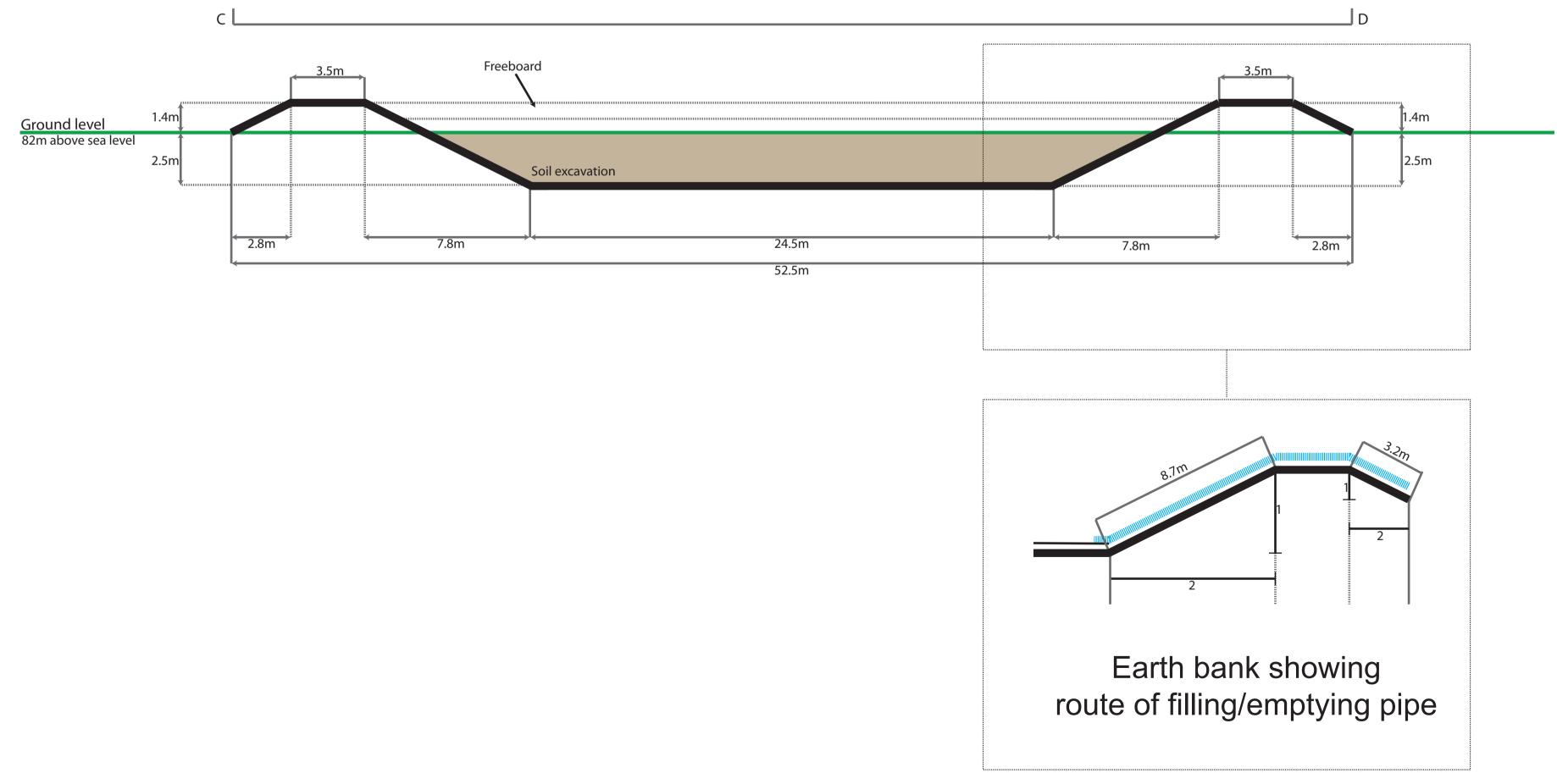
15/03/2017

L Ward

1:500 on A1 (Portrait)









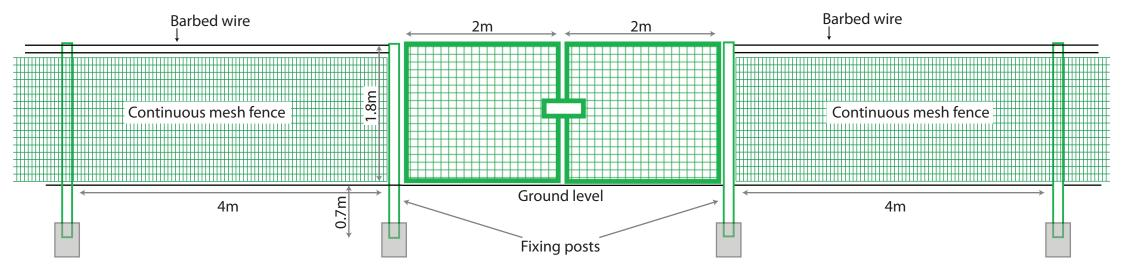
EC035-11 1:150 on A1

Cross Section

16/03/2017

1.0

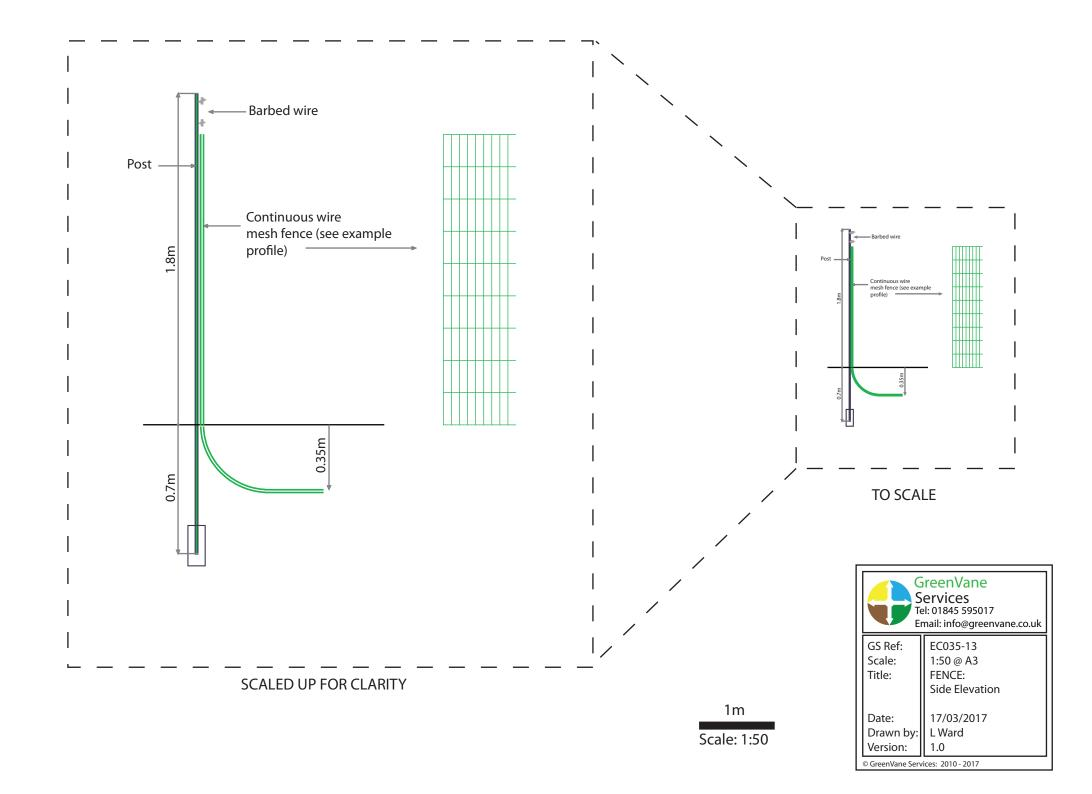
Lagoon design supplied by: Land & Waterscapes
Drg No: ChanningLG01Sections
Production Date: 27/02/2017





2m

Scale: 1:50



Location Plan_Existing 1:1250 10m No.72's land: No.70 & 74's Right of Way Site Boundary Applicant's Boundary North [74s] **(**70) The Firs Village Hall 64\ Proposed development within applicant's boundary only Existing Access to site from Main street along private drive owned by no.72 pea studio. 70 Main Street, Wolston

Consultation 28.07.2015
Client Issue 10.12.2016
Client Issue 21.02.2017
Full Planning 20.04.2017
Full Planning 24.04.2017
Full Planning 25.04.2017

The Old Dairy

Janette Owen

Location Plan

0004 - DR - 001

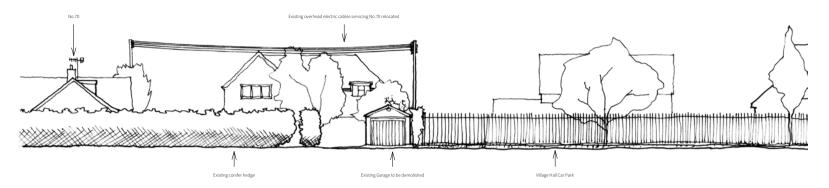
date 25/04/17

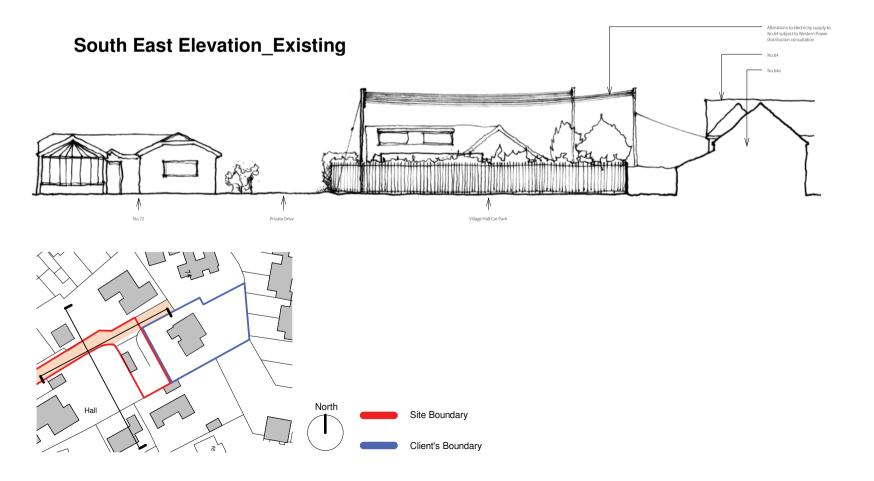
1:1250

drawn PD



North East Elevation_Existing

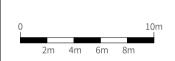


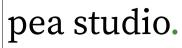


70 Main Street, Wolston

The Old Dairy



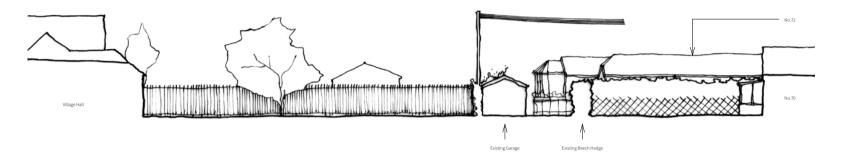




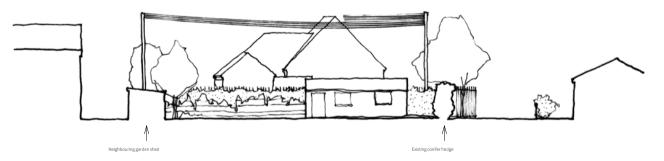
27 Coventry Road Rugby Warwickshire n⊜peastudio.co.uk v

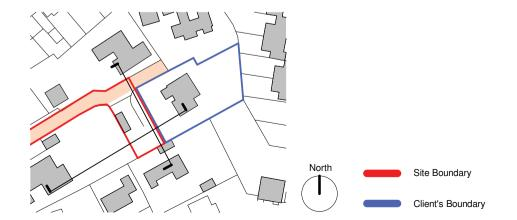
www.peastudio.co.uk

South West Elevation_Existing



North East Elevation_Existing





70 Main Street, Wolston

The Old Dairy

date clear
20/04/17 Janette Owen
scale drawing
1:200 Site Elevations_Existing
drawn checked drawing number rev
PD ROH 0004 - DR - 004 P3
CUtrantipochem/congos Draw/PDLECTS/0004_Jane Owen(02_Drawings/0004_The Old Daty) not
standard notes

1.4.4 devantation must be neighbor on the neighbor of production sentine 1.5 miles of production sentine 1.5 mil

revisio

 P1
 Client Issue
 05.01.20

 P2
 Client Issue
 21.02.20

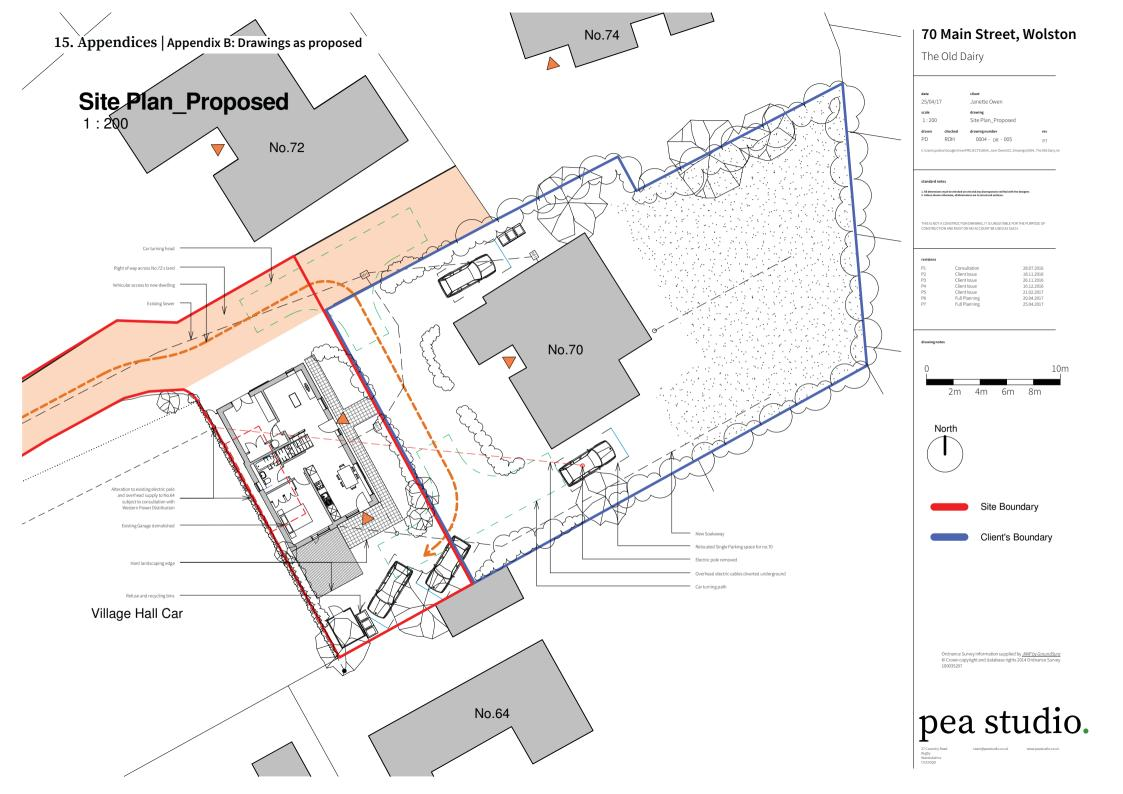
 P3
 Full Planning
 20.04.20

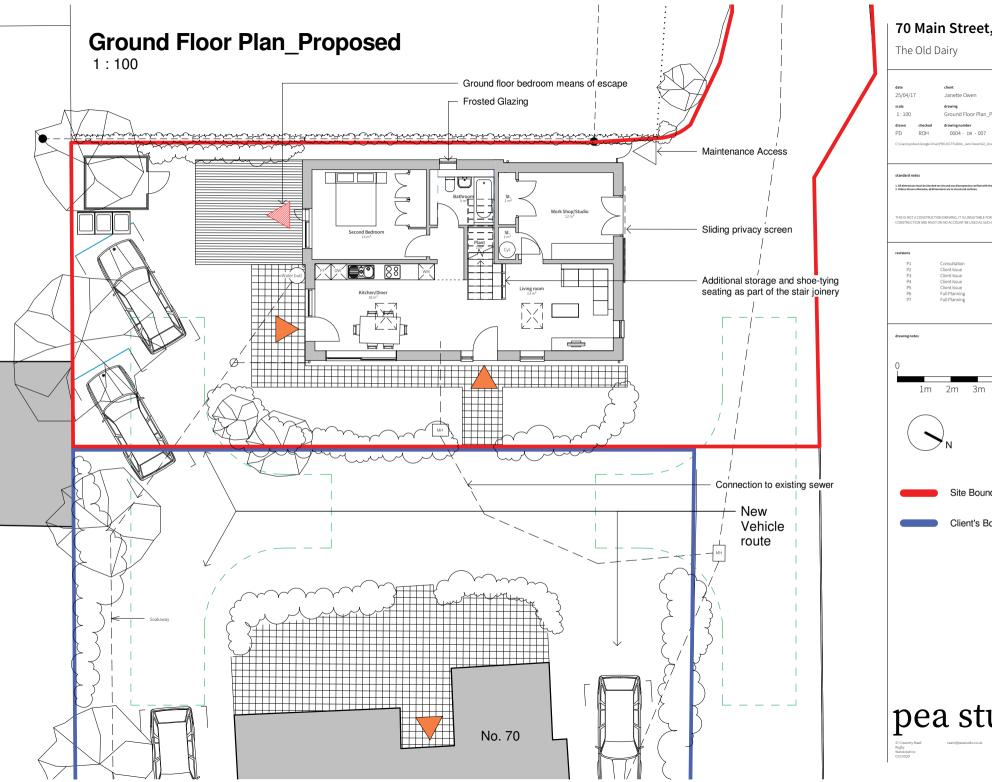
0 10m

4m 6m 8m

pea studio.

27 Coventry Road Rugby Warwickshire www.peastudio.co.uk





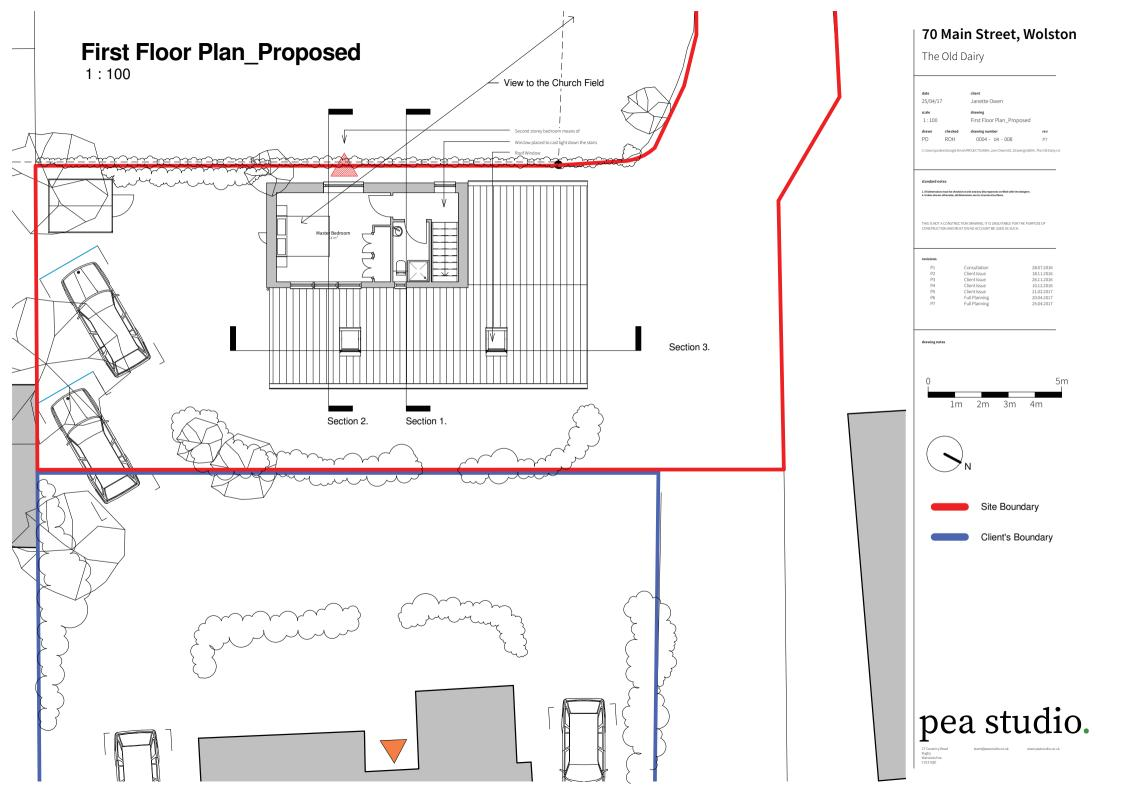
70 Main Street, Wolston

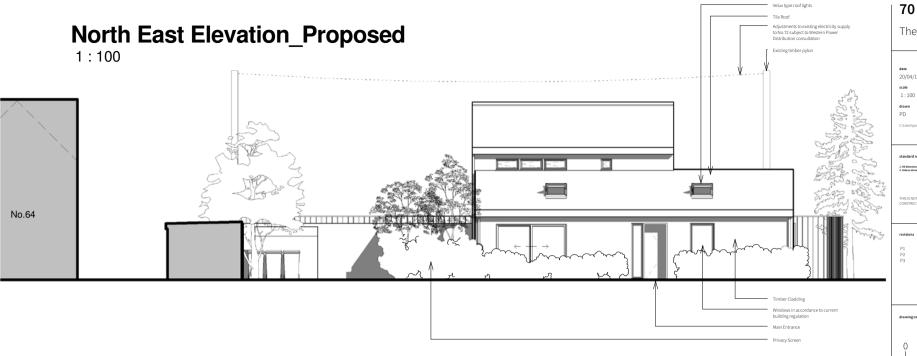


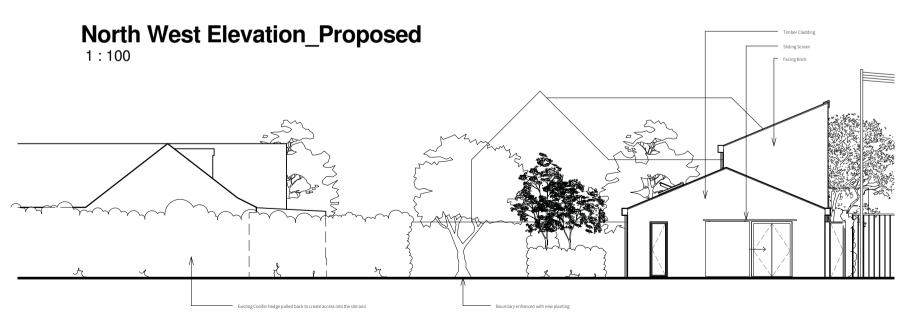
Site Boundary



pea studio.






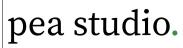


70 Main Street, Wolston

The Old Dairy



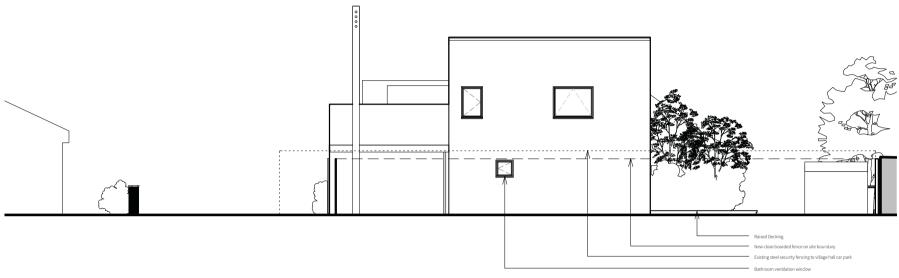
1m 2m 3m 4m



27 Coventry Road Rugby Warwickshire @peastudio.co.uk www.peastudio.c

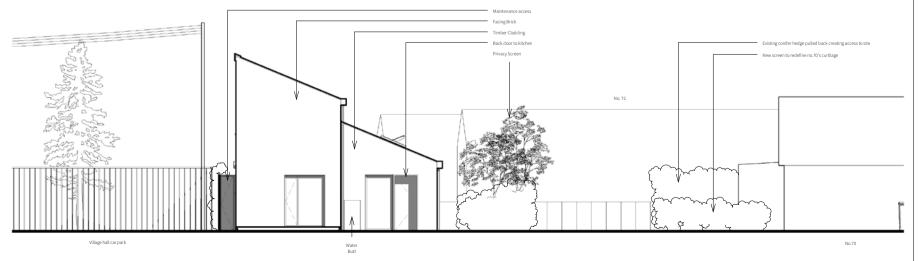
South West Elevation_Proposed

1:100




South East Elevation_Proposed

1:100



70 Main Street, Wolston

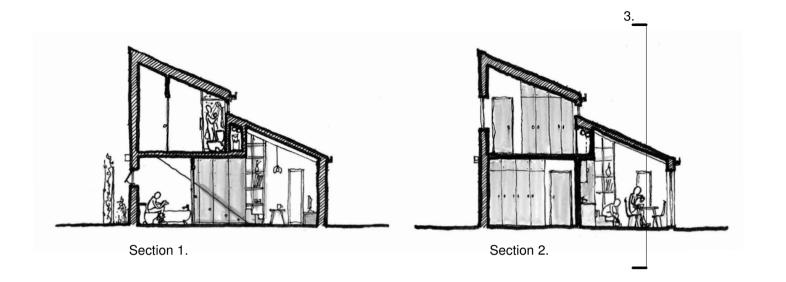
The Old Dairy

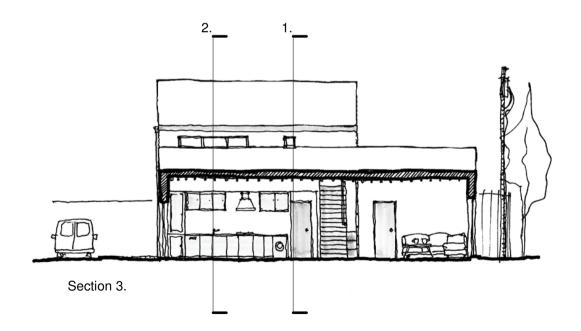


2m 3m

pea studio.

27 Coventry Road Rugby Warwickshire k www.peastudio.co.





70 Main Street, Wolston

The Old Dairy

1m 2m 3m 4m

